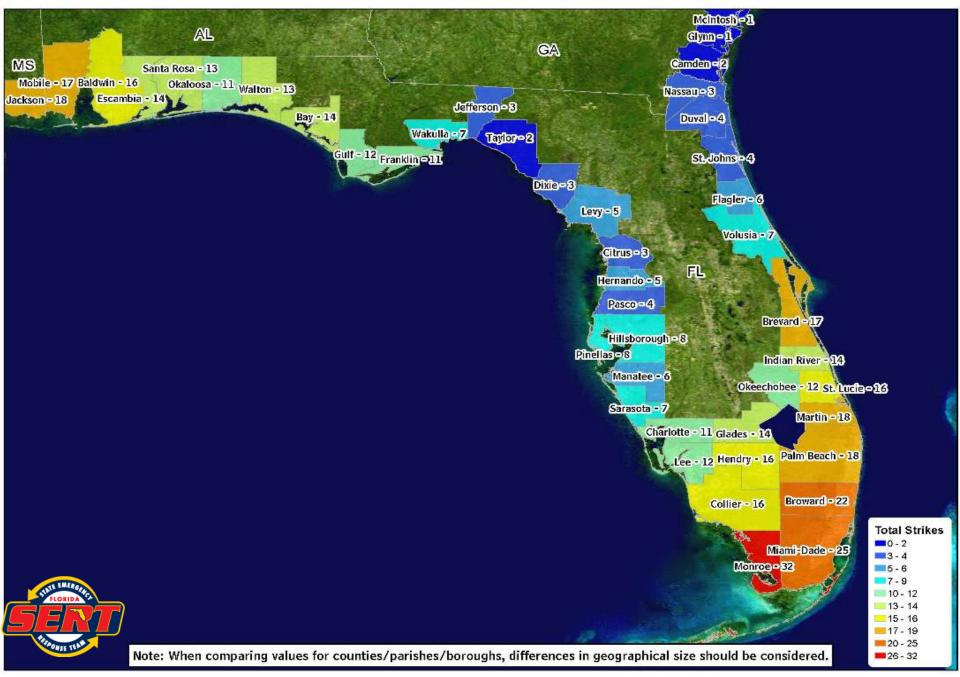
PREPARING FOR THE 2012 HURRICANE SEASON



Hurricane Season 2012 June 1 – November 30

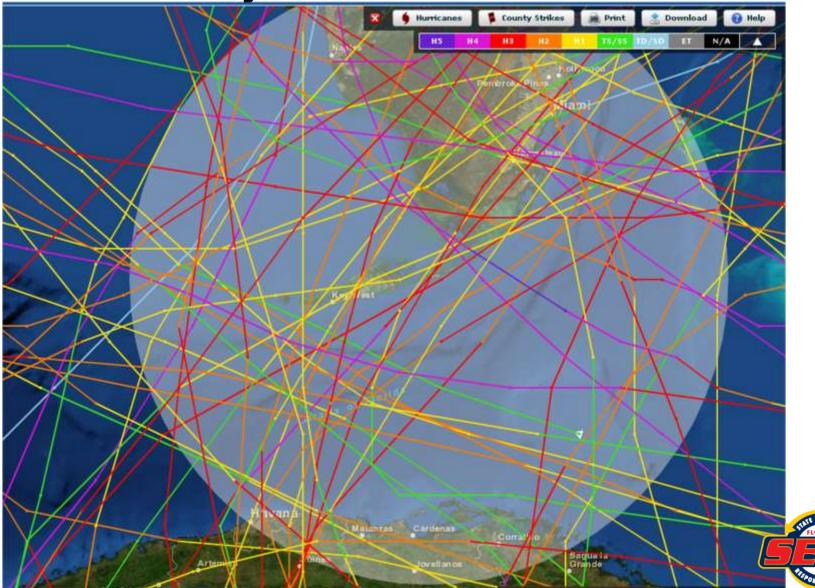




Total number of hurricane strikes by counties/parishes/boroughs, 1900-2010

Data from NWS NHC 46: Hurricane Experience Levels of Coastal County Populations from Texas to Maine. Jerry D. Jarrell, Paul J. Hebert, and Max Mayfield. August, 1992, with updates.

64 Hurricanes within 150 miles of Florida Keys between 1850-2011



1935 – The Labor Day Hurricane

From Tropical Storm to Category 5 in less than 24 hours...



October 1909 – Category 3

NO. 3. AFTER THE HURRICANE, OCT. 10. 09. PIGEON KEY.



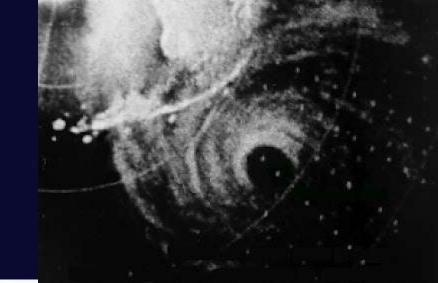
Pub. by W.M.Huber.



10-11-1909 at Simonton and Greene Streets in Key West.

Hurricane Donna – September, 1960





Wilma – October 24, 2005 500 AM EDT



Ocean-side (south side) flooding in Marathon

Inundation 2 to 3 feet above ground throughout the first street block of the Lower Keys



Wilma – October 24, 2005 1100 AM EDT

Waters begin to recede in Key West...

...but severe flooding from the north shore is occurring 50 miles up the road in Marathon







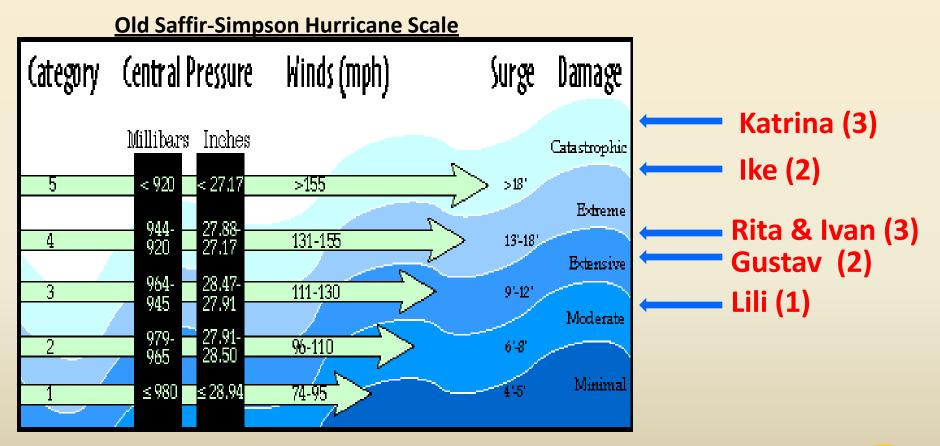




4 Rules Not to Live By... ...in the Florida Keys

- "The storm surge flooding is worst when the winds and weather are the worst."
- "The coral reef protects us from damaging storm surge."
- "Storm surge only comes from the ocean side!"
- "DAMAGING storm surge only comes from the bay side!"

The Intensity of the Hurricane is <u>NOT</u> the Only Factor that Determines Storm Surge Height




http://www.nhc.noaa.gov/aboutsshs.shtml



The depth of water increases QUICKLY south of the Reef.

The depth of water increases SLOWLY north of the Keys and through Florida Bay.

All other things being equal, cyclones that pass north of the Keys AND moving northeast or east will deliver a higher surge.



Evacuation Information





Zone 1: MM 0 to MM 6 Zone 2: MM 6 to MM 40 Zone 3: MM 40 to MM 63 Zone 4: MM 63 to 3-way stop at CR 905-A Zone 5: CR 905-A to mainland Monroe County including Ocean Reef











http://floridaevacuates.com/locator

FloridaEvacuates.com

Shelter Information Home Preparedness Videos Mobile App Links Help

Please note: Only shelters which are currently open will show up in searches. Statuses are handled by the American Red Cross.

Enter your location to find currently open shelters:





Shelters Locator

Locate a nearby emergency shelter by zip code and address. This tool may be used for planning and during an evacuation order.



National Weather Service

View the latest satellite and radar images from the National Weather Service



Florida 511 Real-time traffic information.

travel times, congestion, construction, severe weather and emergency evacuation information.

Shelters Information

Answers to: Should I Stay or Should I Go? What to take and not take? What is an evacuation zone?

Preparedness Videos

Learn how to be prepared in the event of an emergency from hardware store owner

Monroe Co Shelter Via Turnpike



Web Links

Links to other information from sources such as the FEMA and the National Weather Service and Kide Get & Plan



HURRICANE

SHELTER



Evacuations for Monroe County PRIOR TO LANDFALL



• 48 Hours

- Tourists and Visitors
- 36 Hours
 - Mobile Home Populations
 - Special Needs
 - Hospitals and Nursing Homes
- 24 Hours
 - General Population







FLORIDADISASTER.org

Florida Division of Emergency Management



PONSE TEP

www.KidsGetAPlan.com



Please tell us your grade level and Zip Code and click the "Let's Go" button to begin.



Or click on any of the buttons below.



Disaster Supplies List
Water - at least one gallon daily per person for 3 to 7 days
Food - at least enough for 3 to 7 days
 non-perishable packaged or canned food/juices foods for infants or the elderly snack foods non-electric can opener cooking tools, fuel, matches paper plates/plastic utensils
Blankets, pillows, etc.
Clothing - seasonal/rain gear, sturdy shoes
First Aid Kit, medicines, prescription drugs
Special Items - for babies and the elderly
Toiletries - hygiene items
Moisture wipes
Flashlights, batteries
Radio - Battery operated and NOAA All-Hazards Weather Radio
Cash - Banks and ATMs may not be open or available for extended periods
C Keys
Toys, books and games
Important documents - in a waterproof container
 Insurance, medical records, bank account numbers, Social Security card, etc. Document all valuables with videotape if possible
Tools - keep a set with you during the storm
Vehicle fuel tanks filled
Pet care items
 proper identification and immunization records ample supply of food and water a carrier or cage medications muzzle and leash









VULNERABLE INFRASTRUCTURE

- BRIDGES AND ROADWAYS
- POWER LINES
- **•TELEPHONE COMMUNICATIONS AND CELL TOWER OVERLOADS**
- **•WATER LINES**





Florida Pet Friendly Emergency Shelters

Miami-Dade County

Darwin Fuchs Pavilion at the Miami-Dade County Fair & Exposition10901 SW 24th Street .
<u>Pre-registration required</u>

Dr. Michael M. Krop Senior High School, 1410 NE 215th Street, Aventura Pre-registration required

Pet friendly accommodations - reserve early:

Baymont Inn, Cutler Ridge 305-278-0001 Best Western Floridian, Cutler Ridge 305-253-9960 Hampton Inn, Florida City, 305-247-8833 Days Inn Miami Lakes, Hialeah, 305-823-2121 Ramada Inn Miami Airport , 305-823-2000 Days Inn, Homestead, 305-245-1260 Fountainebleau Hilton Resort, Miami Beach , 305-538-2000 Loews, Miami Beach, 305-604-1601 Marriott South Beach, 305-536-7700 The Tides, Miami Beach, 305-604-5070 La Quinta, Miami, 305-599-9902

Monroe County (Florida Keys)

For Category 1 and 2 hurricanes there will be Pet Friendly Shelters open throughout Monroe County. People with special needs may request transportation to shelters allowing pets. <u>Registration Form.</u> Shelters will not open for category 3,4, or 5 storms - you must evacuate to the mainland.

Key West High School, Key West

Poinciana School, Key West

Sugarloaf School. Sugarloaf Key, MM19

Stanley Switlik School, Marathon, MM48

Hotels that will accept pets during a disaster:

Sands of Islamorada,US 1 Mile Marker 80, 305-664-2791 Howard Johnson, Key Largo, US 1 Mile Marker 102, 305-451-1400 The Palms Motel, Key West, 305-294-3146

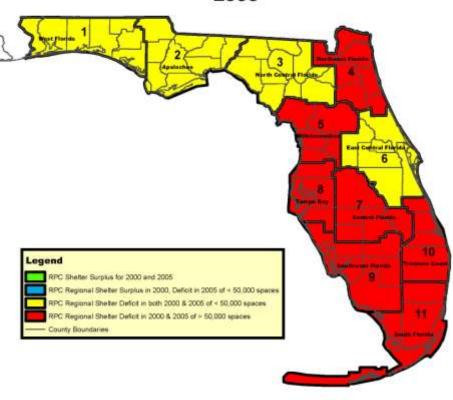


2012 STATEWIDE EMERGENCY SHELTER PLAN

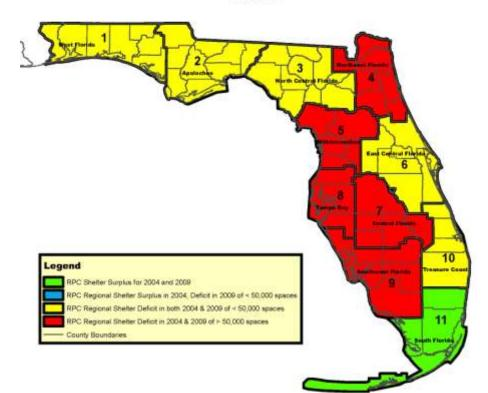


GENERAL POPULATION AND SPECIAL NEEDS SHELTER DEFICITS

Regional General Population and Special Needs Shelter Deficit 2000



Regional General Population and Special Needs Shelter Deficit 2004

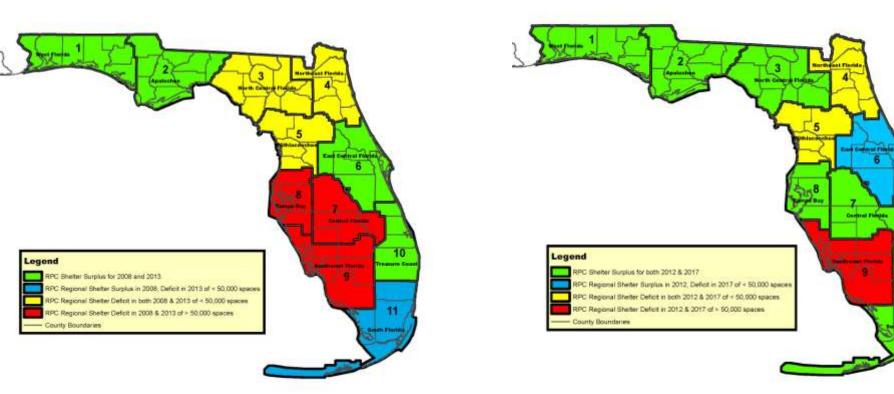




GENERAL POPULATION SHELTER DEFICIT

Regional General Population Shelter Deficit 2008

Regional General Population Shelter Deficit 2012





10

11

SPECIAL NEEDS POPULATION SHELTER DEFICIT

Regional Special Needs Population Shelter Deficit 2008 Regional Special Needs Population Shelter Deficit 2012

